(

MAP REF	CAT.	DESCRIPTION	Authority
Sheet D11			
D11-01	C	Tree Scheduled for Protection	
D11-02	C	Tree Scheduled for Protection	
D11-03	C	Building Scheduled for Protection	
D11-06	C	Tree Scheduled for Protection	
D11-08	C	Tree Scheduled for Protection	
D11-10	C	Archaeological Feature for Protection	
D11-11	A1	Road Proposed to be Stopped, Upland Road. (Refer to APPENDIX B)	ACC
D11-12	C	Tree Scheduled for Protection	
D11-13	C	Tree Scheduled for Protection	
D11-14	C	Tree Scheduled for Protection	
D11-15	A	Martyn Wilson Saline Vegetation	
D11-16	A,C	Tree Scheduled for Protection	AC
D11-17	C	Tree Scheduled for Protection	AC
D11-19	C	Tree Scheduled for Protection	AC
D11-20	В,С	Tree Scheduled for Protection	AC
D11-21	C	Tree Scheduled for Protection	AC
D11-22	A,C	Tree Scheduled for Protection	AC
D11-23	A,C	Tree Scheduled for Protection	AC
D11-24	C	Tree Scheduled for Protection	AC
D11-25	C	Trees Scheduled for Protection	AC
D11-26	C	Tree Scheduled for Protection	AC
D11-27	C	Tree Scheduled for Protection	AC
D11-28	C	Trees Scheduled for Protection	AC
D11-30		Character Control - Former Rawhiti Bowling Club Land	
D11-31	C	Tree Scheduled for Protection_	AC
Sheet D12			
D12-01	C	Tree Scheduled for Protection	





MAP REF	CAT.	DESCRIPTION	Authority
D12-02	A2	Meadowbank Primary School, Waiatarua Road. (Refer to APPENDIX B)	MED
D12-03	C	Tree Scheduled for Protection	
D12-04	C	Geological Feature for Protection	
D12-05	A1	Community Centre, Tahapa Crescent. (Refer to APPENDIX B)	ACC
D12-07	C	Trees Scheduled for Protection	
D12-08	В	Limitation on Residential Unit Density (Refer to APPENDIX B)	
D12-09	В	Limitation on Residential Unit Density and Limitation on Location of Development (Refer to APPENDIX B)	
D12-10	В	Caughey Preston Trust Elderly persons' residential care, 17 Upland Road, Remuera	
D12-11	C	Tree Scheduled for Protection	AC
D12-12	A,C	Tree Scheduled for Protection	AC
CL 4 D12			
Sheet D13	_		
D13-01	В	Concept Plan - St. Johns Road. (Refer to APPENDIX B)	A CC
D13-02	A1	Proposed Public Reserve, south of Thatcher Street. (Refer to APPENDIX B)	ACC
Sheet D14			
D14-01	C	Building Scheduled for Protection	
D14-02	C	Building Scheduled for Protection	
D14-03	C	Tree Scheduled for Protection	
D14-04	A4	Water Supply Purposes, College Road. (Refer to APPENDIX B)	WSL
D14-05	A1	Proposed Eastern Transport Corridor. (Refer to APPENDIX B)	ACC
D14-06	C	Trees Scheduled for Protection	
D14-08	C	Building Scheduled for Protection	
D14-09	A	St Johns Forest	
D14-10	C	Building interiors and site surrounds for Protection	
D14-11	A4	Telecommunication and Radiocommunication and Ancillary Purposes	Telecom NZL
OL 4754			
Sheet D15	~		
D15-01	С	Tree Scheduled for Protection	MED
D15-02	A2	Glen Innes Primary School, Eastview Road. (Refer to APPENDIX B)	MED



MAP REF	CAT.	DESCRIPTION	Authority
D15-03	A2	Kohanga Reo (Early Childhood Education Centre) and Composite School (Kura Kaupapa Maori and Wharekura: Years 1-13) (Refer to APPENDIX B)	MED
D15-04	A2	Glen Taylor Primary School, West Tamaki Road. (Refer to APPENDIX B)	MED
D15-05	A2	Sommerville Special School, Taniwha Street. (Refer to APPENDIX B)	MED
D15-06	В	Concept Plan - Apirana Avenue. (Refer to APPENDIX B)	
D15-07	A4	Electrical Works (Substation), West Tamaki Road/Line Road	VL
D15-08	C	Tree Scheduled for Protection	
Sheet D16			
D16-01	С	Building Scheduled for Protection	MED
D16-02	A2	Glenbrae Primary School, Leybourne Circle. (Refer to APPENDIX B)	MED
D16-03	A2	Tamaki College, Taniwha Street. (Refer to APPENDIX B)	MED
D16-04	A1	Road Proposed to be Stopped, between Kotae Road and Tahaki Road. (Refer to APPENDIX B)	ACC
D16-05	A1	Community Centre, Crossfield Road. (Refer to APPENDIX B)	ACC
D16-06	C	Building Scheduled for Protection	
GL 4 D45			
Sheet D17			
D17-01	С	Archaeological Feature for Protection	
D17-02	В	Tahuna Torea	
Sheet E02			
E02-01	C	Tree Scheduled for Protection	
E02-02	C	Special Yard 6m. See Rule 8.8.1.3D	
E02-03	C	Tree Scheduled for Protection	
E02-04	A1	Proposed Public Reserve, Avondale Road to Fonteyn Street. (Refer to APPENDIX B)	ACC
E02-05	A1	Proposed Public Reserve, Riversdale Road. (Refer to APPENDIX B)	ACC
E02-06	A1	Proposed Public Reserve, Riversdale Road. (Refer to APPENDIX B)	ACC
E02-07	A4	Electrical Works (Substation), Rosebank Road	VL
E02-08	C	Tree scheduled for protection	AC
E02-09	C	Tree scheduled for protection	AC
E02-11	C	Tree scheduled for protection	AC






MAP REF	CAT.	DESCRIPTION	Authority
E02-12	C	Tree scheduled for protection	AC
E02-13	C	Tree scheduled for protection	AC
Sheet E03			
E03-01	C	Tree Scheduled for Protection	
E03-03	A2	Rosebank Primary School, Rosebank Road. (Refer to APPENDIX B)	MED
E03-04	A2	Avondale College and Avondale Intermediate School, Victor Street. (Refer to APPENDIX B)	MED
E03-05	D	Vehicular Access Restriction, Ash Street. See Rule 12.8.2.4	
E03-06	A1	Proposed Public Reserve, Great North Road. (Refer to APPENDIX B)	ACC
E03-07	A2	Avondale Policing Centre. (Refer to APPENDIX B)	MPOLICE
E03-08	A1	Proposed Road to be Closed between Holly Street and Glendon Avenue. Land to be zoned Open Space 1 on closure.	ACC
E03-09	C	Tree scheduled for protection	AC
E03-10	C	Tree scheduled for protection	AC
E03-11	C	Tree scheduled for protection	AC
E03-12	C	Tree scheduled for protection	AC
E03-13	C	Tree scheduled for protection	AC
E03-14	C	Tree scheduled for protection	AC
E03-15	A4	Wastewater Purposes, Combined Sewer Overflow (CSO) Collector Sewers, Seaside Reserve	WSL
Sheet E04			
E04-01	C	Tree Scheduled for Protection	
E04-02	C	Building Scheduled for Protection	
E04-03	C	Tree Scheduled for Protection	
E04-04	C	Tree Scheduled for Protection	
E04-05	C	Tree Scheduled for Protection	
E04-06	A1	Building Line for Road Widening, Woodward Street. Corner Woodward Street and New North Road 2.5m from road boundary. (Refer to APPENDIX B)	ACC
E04-07	C	Geological Feature for Protection	
E04-08	A1	Proposed Reserve and Accessway, Great North Road/Oakley Creek. (Refer to APPENDIX B)	ACC



MAP REF	CAT.	DESCRIPTION	Authority
E04-09	A1	Proposed Public Reserve, Trent Street. Width 10m from railway boundary. (Refer to APPENDIX B)	ACC
E04-11	В	Concept Plan - Hebron Christian College. (Refer to APPENDIX B)	
E04-12	C	Building Scheduled for Protection	
E04-13	A4	Western Ring Route - Waterview Connection, Tunnels, Alan Wood Reserve to Great North Road	NZTA
E04-14	C	Tree scheduled for protection	AC
E04-15	C	Tree scheduled for protection	AC
E04-16	C	Tree scheduled for protection	AC
E04-17	C	Tree scheduled for protection	AC
E04-18	A,B,C	Tree scheduled for protection	AC
E04-19		Waterview Shared Path (Refer to Appendix B)	AT
Sheet E05			
E05-01	C	Tree Scheduled for Protection	
E05-02	C	Tree Scheduled for Protection	
E05-03	C	Building Scheduled for Protection	
E05-04	C	Building Scheduled for Protection	
E05-05	В	Concept Plan - Mt Albert Research Centre. (Refer to APPENDIX B)	
E05-06	C	Building Scheduled for Protection	
E05-07	C	Trees Scheduled for Protection	
E05-08	C	Building Scheduled for Protection	
E05-09	C	Building Scheduled for Protection	
E05-11	C	Building Scheduled for Protection	
E05-12	C	Building Scheduled for Protection	
E05-13	C	Building Scheduled for Protection	
E05-14	C	Building Scheduled for Protection	
E05-16	C	Building Scheduled for Protection	
E05-17	C	Building Scheduled for Protection	
E05-18	C	Tree Scheduled for Protection	
E05-19	C	Building Scheduled for Protection	
E05-20	C	Building Scheduled for Protection	

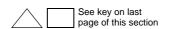




MAP REF	CAT.	DESCRIPTION	Authority
E05-21	C	Trees Scheduled for Protection	
E05-22	C	Building Scheduled for Protection	
E05-24	A2	Mt Albert Grammar School, Alberton Avenue. (Refer to APPENDIX B)	MED
E05-26	A4	Electrical Works (Substation), New North Road	VL
E05-27	A4	Water Supply Purposes, La Veta Avenue. (Refer to APPENDIX B)	WSL
E05-28	A4	Water Supply Purposes, 27 La Veta Avenue. (Refer to APPENDIX B)	WSL
E05-29	С	View Protection to Volcanic Cones Affected Areas. See Diagram E05-29 Appendix C and Rule 5C.7.6.5	
E05-30	C	Tree Scheduled for Protection	
E05-31	C	Archaeological/Geological Feature for Protection	
E05-32	A1	Council Carpark, New North Road. (Refer to APPENDIX B)	ACC
E05-33	A1	Council Carpark, cnr New North Road and Mt Albert Road. (Refer to APPENDIX B)	ACC
E05-34	C	Tree Scheduled for Protection	AC
E05-35	C	Trees Scheduled for Protection	AC
E05-36	C	Trees Scheduled for Protection	AC
E05-37	A2	Te Kura Kaupapa Maori O Maungawhau. (Refer to APPENDIX B)	MED
E05-38	C	Maximum height control 14A Pickens Crescent (Refer to APPENDIX B)	AC
E05-39	C	Tree Scheduled for Protection	AC
E05-40	C	Tree Scheduled for Protection	AC
E05-41	C	Tree Scheduled for Protection	AC
E05-42	C	Tree Scheduled for Protection	AC
E05-43	C	Tree Scheduled for Protection	AC
E05-44	C	Tree Scheduled for Protection	AC
E05-45	C	Tree Scheduled for Protection	AC
E05-46	C	Tree Scheduled for Protection	AC
E05-47	C	Tree Scheduled for Protection	AC
E05-49	C	Tree Scheduled for Protection	AC
E05-50	C	Trees Scheduled for Protection	AC
E05-51	C	Tree Scheduled for Protection	AC
E05-52	C	Tree Scheduled for Protection	AC
E05-53	C	Tree Scheduled for Protection	AC

MAP REF	CAT.	DESCRIPTION	Authority
E05-54	C	Tree Scheduled for Protection	AC
E05-55	C	Tree Scheduled for Protection	AC
E05-56	C	Tree Scheduled for Protection	AC
E05-60	C	Tree Scheduled for Protection	AC
E05-61	C	Tree Scheduled for Protection	AC
E05-62	В,С	Tree Scheduled for Protection	AC
Sheet E06			
E06-01	C	Tree Scheduled for Protection	
E06-02	A2	Edendale Primary School, Sandringham Road. (Refer to APPENDIX B)	MED
E06-03	A1	Building Line for Road Widening, Alberton Avenue, west side 2.5m from road boundary. (Refer to APPENDIX B)	ACC
E06-05	В	Concept Plan - St. Lukes Road. (Refer to APPENDIX B)	
E06-06	A4	Wastewater Purposes, creek at end of Lot 15 Lyon Avenue. (Refer to APPENDIX B)	WSL
E06-07	A1	Library, St Lukes Road. (Refer to APPENDIX B)	ACC
E06-08	A1	Council Carpark, Kitchener Road. (Refer to APPENDIX B)	ACC
E06-09	A	Gribblehurst Lava Flow Forest 1	
E06-10	A	Gribblehurst Lava Flow Forest 2	
E06-11	A	Gribblehurst Lava Flow Forest 3	
E06-12	A	Gribblehurst Lava Flow Forest 4	
E06-13	В	Character Overlay - Sandringham (Refer to APPENDIX B)	
E06-14	C	Assessment criteria re: vehicle use of right of way: 509-511 Sandringham Road (Refer to APPENDIX B)	
E06-15	C	Vehicular Access Restriction, 509-511 Sandringham Road. See Rule 12.8.2.4.	
E06-16	C	Tree Scheduled for Protection	AC
E06-17	C	Tree Scheduled for Protection	AC
E06-18	C	Tree Scheduled for Protection	AC
E06-19	C	Tree Scheduled for Protection	AC
E06-21	C	Tree Scheduled for Protection	AC
Sheet E07			
E07-01	C	Building Scheduled for Protection	





MAP REF	CAT.	DESCRIPTION	Authority
E07-02	A1	Building Line for Road Widening, Balmoral Road. (Refer to APPENDIX B, see Diagram E07-02(a), (b) and (c))	ACC
E07-03	C	Tree Scheduled for Protection	
E07-04	C	Building Scheduled for Protection	
E07-05	C	Tree Scheduled for Protection	
E07-06	C	Tree Scheduled for Protection	
E07-09	C	Tree Scheduled for Protection	
E07-10	C	Tree Scheduled for Protection	
E07-11	C	Tree Scheduled for Protection	
E07-12	A2	Balmoral Intermediate School, Eldon Road/Brixton Road. (Refer to APPENDIX B)	MED
E07-13	A2	Maungawhau Primary School, Ellerton Road. (Refer to APPENDIX B)	MED
E07-14	A2	Police Station, Halston Road. (Refer to APPENDIX B)	MPOLICE
E07-15	C	Tree Scheduled for Protection	
E07-20	A4	Electrical Works (Substation), Balmoral Road	VL
E07-21	C	Tree Scheduled for Protection	
E07-22	C	Trees Scheduled for Protection	
E07-23	C	Building Scheduled for Protection	
E07-24	C	Building Scheduled for Protection	
E07-25	В	Character Overlay - Balmoral (Refer to APPENDIX B)	
E07-26	C	Trees Scheduled for Protection	AC
E07-27	C	Trees Scheduled for Protection	AC
E07-28	C	Tree Scheduled for Protection	AC
E07-29	C	Tree Scheduled for Protection	AC
E07-30	C	Tree Scheduled for Protection	AC
E07-31	C	Tree Scheduled for Protection	AC
E07-32	C	Tree Scheduled for Protection	AC
E07-33	В	Business 2-Additional Controls 16 Rocklands Avenue, Balmoral. (refer to APPENDIX B)	AC
Sheet E08			
E08-01	C	Tree Scheduled for Protection	
E08-02	C	Tree Scheduled for Protection	
E08-03	C	Tree Scheduled for Protection	



CITY OF AUCKLAND - DISTRICT PLAN

MAP REF	CAT.	DESCRIPTION	Authority
E08-04	C	Tree Scheduled for Protection	
E08-05	C	Building Scheduled for Protection	
E08-06	C	Tree Scheduled for Protection	
E08-07	C	Tree Scheduled for Protection	
E08-08	A1	Building Line for Road Widening, Balmoral Road. (Refer to APPENDIX B)	ACC
E08-09	C	Tree Scheduled for Protection	
E08-10	C	Tree Scheduled for Protection	
E08-11	C	Tree Scheduled for Protection	
E08-12	C	Tree Scheduled for Protection	
E08-13	C	Tree Scheduled for Protection	
E08-14	C	Tree Scheduled for Protection	
E08-15	В	Concept Plan - Auckland College of Education. (Refer to APPENDIX B)	
E08-16	C	Tree Scheduled for Protection	
E08-18	C	Tree Scheduled for Protection	
E08-19	A1	Council Carpark, Essex Road. (Refer to APPENDIX B)	ACC
E08-20	C	Tree Scheduled for Protection	
E08-21	A2	Auckland College of Education, Epsom Avenue. (Refer to APPENDIX B)	MED
E08-22	A2	Secondary School (Eden Campus) including teen parenting unit and ancillary childcare facility	MED
E08-28	C	Building Scheduled for Protection	
E08-29	C	Trees Scheduled for Protection	
E08-30	C	Tree Scheduled for Protection	
E08-31	C	Tree Scheduled for Protection	
E08-32	C	Tree Scheduled for Protection	
E08-33	C	Tree Scheduled for Protection	
E08-35	C	Building Scheduled for Protection	
E08-36	A2	Auckland Normal Intermediate School, Poronui Street/Disraeli Street. (Refer to APPENDIX B)	MED
E08-37	A1	Proposed Recreation Reserve, Mt Eden/Balmoral Roads. (Refer to APPENDIX B)	ACC
E08-38	В	Mt Eden Village Centre Plan (Refer to APPENDIX B)	
E08-39	C	Building and Site Surrounds Scheduled for Protection (refer to APPENDIX B)	
E08-40	C	Building and Site Surrounds Scheduled for Protection (refer to APPENDIX B)	





MAP REF	CAT.	DESCRIPTION	Authority
E08-41	C	Building and Site Surrounds Scheduled for Protection (refer to APPENDIX B)	
E08-42	C	Building and Site Surrounds Scheduled for Protection (Refer to APPENDIX B)	
E08-43		Telecommunications and Radiocommunication and Ancillary Purposes	Chorus NZL &
			Telecom NZL
E08-44	C	Tree Scheduled for Protection	AC
E08-45	C	Tree Scheduled for Protection	AC
E08-46	A,B,C	Tree Scheduled for Protection	AC
E08-47	C	Tree Scheduled for Protection	AC
E08-48	C	Tree Scheduled for Protection	AC
E08-49	C	Tree Scheduled for Protection	AC
E08-50	A,C	Tree Scheduled for Protection	AC
E08-51	C	Tree Scheduled for Protection	AC
E08-52	C	Tree Scheduled for Protection	AC
E08-53	A,B,C	Tree Scheduled for Protection	AC
E08-54	C	Tree Scheduled for Protection	AC
E08-55	C	Trees Scheduled for Protection	AC
E08-56	C	Tree Scheduled for Protection	AC
E08-57	C	Tree Scheduled for Protection	AC
E08-58	C	Trees Scheduled for Protection	AC
E08-59	C	Tree Scheduled for Protection	AC
E08-60	C	Tree Scheduled for Protection	AC
E08-61	C	Tree Scheduled for Protection	AC
E08-62	C	Tree Scheduled for Protection	AC
E08-63	C	Tree Scheduled for Protection	AC
E08-64	C	Tree Scheduled for Protection	AC
E08-65	A,C	Tree Scheduled for Protection	AC
E08-66	C	Tree Scheduled for Protection	AC
E08-67	C	Tree Scheduled for Protection	AC
E08-68	A,C	Trees Scheduled for Protection	AC
E08-69	C	Tree Scheduled for Protection	AC
E08-70	C	Tree Scheduled for Protection	AC



MAP REF	CAT.	DESCRIPTION	Authority
E08-71	C	Tree Scheduled for Protection	AC
E08-72	C	Tree Scheduled for Protection	AC
E08-73	C	Tree Scheduled for Protection	AC
E08-74	C	Tree Scheduled for Protection	AC
E08-75	C	Tree Scheduled for Protection	AC
E08-76	C	Tree Scheduled for Protection	AC
E08-77	C	Tree Scheduled for Protection	AC
E08-78	C	Tree Scheduled for Protection	AC
E08-79	C	Tree Scheduled for Protection	AC
E08-81	C	Tree Scheduled for Protection	AC
Sheet E09			
E09-01	C	Tree Scheduled for Protection	
E09-02	В	Concept Plan - Dilworth School. (Refer to APPENDIX B)	
E09-03	C	Tree Scheduled for Protection	
E09-05	C	Tree Scheduled for Protection	
E09-06	C	Tree Scheduled for Protection	
E09-07	C	Tree Scheduled for Protection	
E09-08	C	Tree Scheduled for Protection	
E09-09	C	Tree Scheduled for Protection	
E09-10	C	Tree Scheduled for Protection	
E09-11	C	Building Scheduled for Protection	
E09-13	C	Tree Scheduled for Protection	
E09-14	C	Tree Scheduled for Protection	
E09-15	C	Tree Scheduled for Protection	
E09-18	В	Concept Plan - Diocesan School for Girls. (Refer to APPENDIX B)	
E09-19	C	Tree Scheduled for Protection	
E09-20	C	Trees Scheduled for Protection	
E09-21	C	Tree Scheduled for Protection	
E09-23	C	Building Scheduled for Protection	
E09-25	A1	Library, Manukau Road. (Refer to APPENDIX B)	ACC



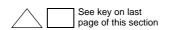


MAP REF	CAT.	DESCRIPTION	Authority
E09-29	A2	Epsom Normal Primary School, The Drive. (Refer to APPENDIX B)	MED
E09-32	В	Concept Plan - Alexandra Park. (Refer to APPENDIX B)	
E09-33	В	Concept Plan - NZ Expo Centre, Auckland Showground. (Refer to APPENDIX B)	
E09-34	C	Tree Scheduled for Protection	
E09-35	C	Archaeological/Geological Feature for Protection	
E09-36	C	Building Scheduled for Protection	
E09-37	C	Building Scheduled for Protection	
E09-38	C	Building Scheduled for Protection	
E09-39	C	Building Scheduled for Protection	
E09-41	C	Tree Scheduled for Protection	
E09-42	C	Tree Scheduled for Protection	
E09-43	C	Tree Scheduled for Protection	
E09-44	C	Tree Scheduled for Protection	
E09-45	C	Trees Scheduled for Protection	
E09-46	C	Tree Scheduled for Protection	
E09-48	C	Building Scheduled for Protection	
E09-49	C	Building Scheduled for Protection	
E09-50	В	Concept Plan - St Cuthberts College. (Refer to APPENDIX B)	
E09-51	A2	Kohia Primary School. (Refer to APPENDIX B)	MED
E09-52	A1	Proposed Open Space Reserve: Recreation. Part of 10 Wilding Avenue. (Refer to APPENDIX B)	ACC
E09-53	В	Concept Plan - Manukau Road/Campbell Crescent. (Refer to APPENDIX B)	ACC
E09-54	C	Building Scheduled for Protection	
E09-55	В	Concept Plan - Greenlane West (Refer to APPENDIX B)	
E09-57	C	Building Scheduled for Protection (Refer to APPENDIX B)	
E09-58	C	Tree Scheduled for Protection	AC
E09-59	C	Tree Scheduled for Protection	AC
E09-60	C	Tree Scheduled for Protection	AC
E09-61	A,C	Tree Scheduled for Protection	AC
E09-62	C	Tree Scheduled for Protection	AC
E09-63	C	Tree Scheduled for Protection	AC
E09-64	С	Tree Scheduled for Protection	AC



MAP REF	CAT.	DESCRIPTION	Authority
E09-66	C	Tree Scheduled for Protection	AC
E09-67	В,С	Tree Scheduled for Protection	AC
E09-68	В,С	Tree Scheduled for Protection	AC
E09-69	C	Tree Scheduled for Protection	AC
E09-70	C	Tree Scheduled for Protection	AC
E09-71	A,C	Tree Scheduled for Protection	AC
E09-72	A,C	Tree Scheduled for Protection	AC
E09-73	A,C	Tree Scheduled for Protection	AC
E09-74	A,C	Tree Scheduled for Protection	AC
E09-75	C	Tree Scheduled for Protection	AC
E09-76	C	Tree Scheduled for Protection	AC
E09-77	A,B,C	Tree Scheduled for Protection	AC
E09-78	C	Tree Scheduled for Protection	AC
E09-79	C	Tree Scheduled for Protection	AC
E09-80	A,C	Tree Scheduled for Protection	AC
E09-81	C	Tree Scheduled for Protection	AC
E09-82	C	Tree Scheduled for Protection	AC
E09-84	C	Tree Scheduled for Protection	AC
E09-85	C	Tree Scheduled for Protection	AC
E09-86	C	Tree Scheduled for Protection	AC
E09-87	C	Trees Scheduled for Protection	AC
E09-88	C	Trees Scheduled for Protection	AC
E09-89	C	Tree Scheduled for Protection	AC
E09-96	C	Maximum height control 47A Mt St John Avenue, Epsom. (Refer to Appendix B)	
Sheet E10			
E10-01	D	Interchange Controls, Motorway Access. See Rule 12.8.2.5	
E10-02	C	Tree Scheduled for Protection	
E10-03	C	Tree Scheduled for Protection	
E10-04	A1	Greenlane East, between Great South Road and Remuera Road. (Refer to APPENDIX B)	ACC
E10-05	C	Tree Scheduled for Protection	





MAP REF	CAT.	DESCRIPTION	Authority
E10-06	C	Tree Scheduled for Protection	
E10-07	A1	Building Line for Road Widening, Greenlane East. (Refer to APPENDIX B)	ACC
E10-09	C	Tree Scheduled for Protection	
E10-11	C	Tree Scheduled for Protection	
E10-12	A2	Remuera Primary School, Dromorne Road. (Refer to APPENDIX B)	MED
E10-13	A2	Cornwall Park Primary School, Greenlane West (cnr Wheturangi). (Refer to APPENDIX B)	MED
E10-14	В	Concept Plan - Great South Road. (Refer to APPENDIX B)	
E10-15	A4	Water Supply Purposes, Mt Hobson Domain. (Refer to APPENDIX B)	
E10-16	A1	Council Carpark, Greenlane West (Nolan Road cnr). (Refer to APPENDIX B)	ACC
E10-17	A1	Community Facility (Hall), Greenlane West. (Refer to APPENDIX B)	ACC
E10-18	C	Building Scheduled for Protection	
E10-19	C	Building Scheduled for Protection	
E10-22	В	Concept Plan - Laura Ferguson Trust for Disabled Persons. (Refer to APPENDIX B)	
E10-23	C	Building Scheduled for Protection	
E10-24	C	Tree Scheduled for Protection	
E10-25	C	Tree Scheduled for Protection	
E10-26	C	Tree Scheduled for Protection	
E10-27	C	Tree Scheduled for Protection	
E10-28	C	Tree Scheduled for Protection	
E10-29	C	Tree Scheduled for Protection	
E10-30	C	Tree Scheduled for Protection	
E10-31	C	Tree Scheduled for Protection	
E10-32	C	Tree Scheduled for Protection	
E10-33	C	Tree Scheduled for Protection	
E10-34	C	Tree Scheduled for Protection	
E10-35	C	Tree Scheduled for Protection	
E10-36	C	Tree Scheduled for Protection	
E10-37	C	Tree Scheduled for Protection	
E10-38	C	Tree Scheduled for Protection	
E10-39	C	Tree Scheduled for Protection	



CITY OF AUCKLAND - DISTRICT PLAN

MAP REF	CAT.	DESCRIPTION	Authority
E10-40	C	Tree Scheduled for Protection	
E10-42	C	Tree Scheduled for Protection	
E10-43	C	Tree Scheduled for Protection	
E10-44	C	Trees Scheduled for Protection	
E10-45	C	Building Scheduled for Protection	
E10-46	в,с	Tree Scheduled for Protection	AC
E10-47	C	Trees Scheduled for Protection	AC
E10-48	в,с	Tree Scheduled for Protection	AC
Sheet E11			
E11-01	C	Tree Scheduled for Protection	
E11-03	A2	Remuera Intermediate School, St Vincent Avenue/Ascot Avenue. (Refer to APPENDIX B)	MED
E11-04	C	Building Scheduled for Protection	
E11-05	В	Concept Plan - Ellerslie Racecourse. (Refer to APPENDIX B)	
E11-06	A1	Council Carpark, Clonbern Road. (Refer to APPENDIX B)	ACC
E11-07	A1	Library, Remuera Rd (cnr St Vincent Avenue). (Refer to APPENDIX B)	ACC
E11-08	C	Building Scheduled for Protection	
E11-09	C	Trees Scheduled for Protection	
E11-11	C	Tree Scheduled for Protection	
E11-12	C	Trees Scheduled for Protection	
E11-13	C	Tree Scheduled for Protection	
E11-14	C	Tree Scheduled for Protection	
E11-15	C	Tree Scheduled for Protection	
E11-16	C	Building Scheduled for Protection	
E11-17	C	Trees Scheduled for Protection	
E11-18	В	Concept Plan - Greenlane East. (Refer to APPENDIX B)	
E11-19	В	Concept Plan - Clonburn Road. (Refer to APPENDIX B)	
E11-20	В	Limitation on maximum height (Refer to APPENDIX B)	
E11-21	C	Building Schedule for Protection	
E11-22	В	Concept Plan - Mitchelson Street (refer to APPENDIX B)	
E11-23	C	Building and Site Surrounds Scheduled for Protection (refer to APPENDIX B)	





MAP REF	CAT.	DESCRIPTION	Authority
E11-24	В	Lava caves (Refer to APPENDIX 3B)	
E11-25		Concept Plan - Ellerslie Racecourse (Refer to APPENDIX B)	
E11-26	C	Tree Scheduled for Protection	AC
E11-27	C	Tree Scheduled for Protection	AC
E11-28	C	Tree Scheduled for Protection	AC
E11-29	A,B,C	Tree Scheduled for Protection	AC
E11-30	C	Tree Scheduled for Protection	AC
E11-31	C	Tree Scheduled for Protection	AC
E11-32	C	Tree Scheduled for Protection	AC
E11-33	C	Tree Scheduled for Protection	AC
E11-34	C	Tree Scheduled for Protection	AC
E11-35	A,B,C	Tree Scheduled for Protection	AC
E11-36	C	Tree Scheduled for Protection	AC
Sheet E12			
E12-02	C	Tree Scheduled for Protection	
E12-03	A1	Council Carpark, Remuera Road. (Refer to APPENDIX B)	ACC
E12-05	A4	Electrical Works (Substation), Minto Road	VL
E12-06	C	Building Scheduled for Protection. (Refer to APPENDIX B)	
E12-07	C	Building Scheduled for Protection	
E12-08	C	Tree Scheduled for Protection	
E12-09	C	Tree Scheduled for Protection	
E12-10	C	Building and Site Surrounds Scheduled for Protection	
E12-11	C	Tree Scheduled for Protection	AC
E12-12	в,с	Tree Scheduled for Protection	AC
E12-13	C	Tree Scheduled for Protection	AC
E12-14	C	Tree Scheduled for Protection	AC
Sheet E13			
E13-01	В	Additional requirements to apply to Lunn Avenue Business 4 zone	
E13-02	В	Residential 6b zoned land adjacent to Ngahue Drive	
E13-03	В	Waiatarua Wetland	



MAP REF	CAT.	DESCRIPTION	Authority
E13-04	В	Concept Plan - 69-71 Ballarat Street, Ellerslie (Refer to APPENDIX B)	
Sheet E14			
E14-01	C	Tree Scheduled for Protection	
E14-02	В	Concept Plan. (Refer to APPENDIX B)	
E14-03	A1	Mt Wellington Quarry	
E14-04	A4	Electrical Works (Substation), College Road (cnr Merton Road)	VL
E14-06	A1	Additional height and amenity provisions	
E14-07	A1	Mt Wellington Quarry	
E14-08	В	Concept Plan - Auckland Netball Centre- Ngahue Reserve	
E14-09	A2	Mt Wellington Primary and Early Childhood Centre	MED
E14-10	В	Tamaki Mixed Use Overlay (Refer to APPENDIX B)	
Sheet E15			
E15-01	A1	Land required for Regional Road. (Refer to APPENDIX B)	ACC
E15-06	A2	Glen Innes Community Policing Centre, Line Road (cnr Taniwha Street)	MPOLICE
E15-07	A2	Ruapotaka Primary School, Tripoli Road. (Refer to APPENDIX B)	MED
E15-08	A2	Pt England Primary School, Pt England Road. (Refer to APPENDIX B)	MED
E15-09	A4	Wastewater Purposes, Maybury Street. (Refer to APPENDIX B, see Diagram E15-09)	WSL
E15-10	A1	Council Carpark, Stratton Lane. (Refer to APPENDIX B)	ACC
E15-11	A1	Council Carpark, Line Road. (Refer to APPENDIX B)	ACC
E15-12	C	Trees Scheduled for Protection	
E15-13	C	Trees Scheduled for Protection	
E15-14	C	Tree Scheduled for Protection	
E15-15	В	Limitation on maximum height and development within the stormwater overland flow path (Refer to APPENDIX B)	
E15-16	В	Special height limit for the former Tamaki Girls College site, corner of Taniwha Street and Elstree Avenue (Refer to APPENDIX B)	
E15-17	В	Additional limitations for flood risk (Refer to APPENDIX B)	



MAP REF	CAT.	DESCRIPTION	Authority
Sheet E16			
E16-01	A4	Wastewater Purposes, Riverside Avenue and Dunkirk Road. (Refer to APPENDIX B)	WSL
E16-02	C	Trees Scheduled for Protection	
E16-03	C	Trees Scheduled for Protection	
E16-04	C	Geological Feature for Protection	
E16-05	A4	Wastewater Purposes, Pt England Reserve.	WSL
E16-06	A	Omaru Creek	
Sheet F02			
F02-01	A4	Electricity Transmission Purposes, Ash Street. (Refer to APPENDIX B)	TRNSPWR
F02-02	C	Tree Scheduled for Protection	
Sheet F03			
F03-01	C	Trees Scheduled for Protection	
F03-04	В	Concept Plan - Avondale Racecourse. (Refer to APPENDIX B)	
F03-05	A1	Proposed Road, Elm Street. (Refer to APPENDIX B)	
F03-06	A1	Council Carpark, Rosebank Road. (Refer to APPENDIX B)	ACC
F03-07	A1	Building Line for Road Widening, Ash Street, east side 5m from road boundary. (Refer to APPENDIX B)	ACC
F03-08	A1	Avondale Branch Library and Community Centre, Rosebank Road. (Refer to APPENDIX B)	ACC
F03-09	A2	Avondale Primary School, Crayford Street. (Refer to APPENDIX B)	MED
F03-10	C	Building Scheduled for Protection	
F03-11	C	Building Scheduled for Protection	
F03-12	C	Building Scheduled for Protection	
F03-13	A4	Telecommunication and Radiocommunication and Ancillary Purposes	Telecom NZL
F03-14	C	Tree Scheduled for Protection	AC
F03-15	A4	Wastewater Purposes, Combined Sewer Overflow (CSO) Collector Sewer, Wingate Street	WSL
			
Sheet F04			
F04-01	C	Building Scheduled for Protection	



MAP REF	CAT.	DESCRIPTION	Authority
F04-02	C	Tree Scheduled for Protection	
F04-03	C	Tree Scheduled for Protection	
F04-04	C	Tree Scheduled for Protection	
F04-07	C	Tree Scheduled for Protection	
F04-08	A4	Electrical Works (Substation), Chalmers Street	VL
F04-09	C	Tree Scheduled for Protection	
F04-10	C	Tree Scheduled for Protection	
F04-11	C	Tree Scheduled for Protection	
F04-12	A2	New Windsor Primary School, New Windsor Road. (Refer to APPENDIX B)	MED
F04-13	C	Special Yard, 9m. See Rule 8.8.1.3D	
F04-14	A1	Building Line for Road Widening, Wolverton Street, 3.66m from road boundary. (Refer to APPENDIX B)	ACC
F04-15	A1	Building Line for Road Widening, Blockhouse Bay Road. (Refer to APPENDIX B)	ACC
F04-17	C	Building Scheduled for Protection	
F04-19	C	Building Scheduled for Protection	
F04-20	C	Tree Scheduled for Protection	AC
F04-21	C	Trees Scheduled for Protection	AC
F04-22	A4	Wastewater Purposes, Combined Sewer Overflow (CSO) Collector Sewer, Alan Wood Reserve	WSL
Sheet F05			
F05-01	В	Concept Plan - Richardson Road. (Refer to APPENDIX B)	
F05-02	A1	Building Line for Road Widening, Owairaka Avenue, south side 3m from road boundary. (Refer to APPENDIX B)	ACC
F05-03	A1	Building Line for Road Widening, Richardson and Stoddard Roads intersection, 6m from road boundary. (Refer to APPENDIX B)	ACC
F05-04	A2	Owairaka Primary School, Richardson Road. (Refer to APPENDIX B)	MED
F05-05	A4	Proposed Motorway; Proposed Motorway and Railway; Proposed Road, Hayr Road to Richardson Road. (Refer to APPENDIX B)	TRANSIT
F05-06	C	Geological Feature for Protection	
F05-07	A1	Council Carpark, Stoddard Road. (Refer to APPENDIX B)	ACC





MAP REF	CAT.	DESCRIPTION	Authority
F05-08	A1	Community Use: Sport, Recreation and Community Facilities. (Refer to APPENDIX B)	ACC
F05-09	В	Land subject to additional consents; 25 Valonia St, Avondale	
F05-10	В	Christ the King Parish Precinct (Refer to APPENDIX B)	
F05-11	A4	Western Ring Route - Waterview Connection, Maioro Street to Alan Wood Reserve	NZTA
F05-12	С	Tree Scheduled for Protection	AC
Sheet F06			
F06-01	A2	Wesley Primary School, O'Donnell Avenue. (Refer to APPENDIX B)	MED
F06-02	A2	Wesley Intermediate School, Sandringham Road. (Refer to APPENDIX B)	MED
F06-03	A1	Building Line for Road Widening, Mt Albert Road and Owairaka Avenue intersection, 2.5m from road boundary. (Refer to APPENDIX B)	ACC
F06-04	A1	Building Line for Road Widening, Mount Albert Road, 3m from road boundary. (Refer to APPENDIX B)	ACC
F06-05	A1	Building Line for Road Widening, Mt Albert Road and Sandringham Road intersection, 2.5m from road boundary. (Refer to APPENDIX B)	ACC
F06-06	A1	Community Centre, May Road. (Refer to APPENDIX B)	ACC
F06-07	A4	Electrical Works (Substation), Mt Albert Road (cnr Sandringham)	VL
F06-08	C	Tree Scheduled for Protection	AC
F06-09	C	Tree Scheduled for Protection	AC
F06-10	C	Tree Scheduled for Protection	AC
F06-11	C	Tree Scheduled for Protection	AC
F06-12	C	Tree Scheduled for Protection	AC
F06-13	C	Tree Scheduled for Protection	AC
F06-14	C	Tree Scheduled for Protection	AC
F06-15	В,С	Trees Scheduled for Protection	AC
Sheet F07			
F07-01	C	Tree Scheduled for Protection	
F07-02	A2	Dominion Road Primary School, Dominion Road/Mt Albert Road. (Refer to APPENDIX B)	MED
F07-03	A2	Special School Sunnydene, Smallfield Avenue/McCullough Avenue. (Refer to APPENDIX B)	MED



MAP REF	CAT.	DESCRIPTION	Authority
F07-05	A4	Water Supply Purposes, Big King Reserve. (Refer to APPENDIX B)	WSL
F07-06	C	Geological Feature for Protection	
F07-09	C	Geological Feature for Protection	
F07-10	C	Geological Feature for Protection	
F07-11	C	Geological Feature for Protection	
F07-13	A1	Council Carpark, Mt Albert Road. (Refer to APPENDIX B)	ACC
F07-14	C	Tree Scheduled for Protection	
F07-15	A4	Telecommunication and Radiocommunication and Ancillary Purposes	Telecom NZL
F07-16	C	Tree Scheduled for Protection	AC
F07-17	C	Tree Scheduled for Protection	AC
F07-18	C	Tree Scheduled for Protection	AC
Sheet F08			
F08-01	C	Tree Scheduled for Protection	
F08-02	C	Building Scheduled for Protection	
F08-03	C	Building Scheduled for Protection	
F08-04	C	Archaeological/Geological Feature for Protection	
F08-05	A1	Building Line for Road Widening, Mt Eden Road. (Refer to APPENDIX B)	ACC
F08-06	A1	Building Line for Road Widening, Mt Eden Road, 2m from road boundary. (Refer to APPENDIX B)	ACC
F08-07	C	Building Scheduled for Protection	
F08-08	C	Tree Scheduled for Protection	
F08-09	C	Tree Scheduled for Protection	
F08-10	C	Tree Scheduled for Protection	
F08-11	C	Tree Scheduled for Protection	
F08-12	C	Tree Scheduled for Protection	
F08-13	A,C	Tree Scheduled for Protection	AC
F08-14	A,C	Tree Scheduled for Protection	AC
F08-15	A,C	Tree Scheduled for Protection	AC
F08-16	A,C	Tree Scheduled for Protection	AC
F08-17	A,C	Tree Scheduled for Protection	AC






MAP REF	CAT.	DESCRIPTION	Authority
F08-18	A,C	Tree Scheduled for Protection	AC
F08-19	A,C	Tree Scheduled for Protection	AC
F08-20	A,C	Tree Scheduled for Protection	AC
F08-21	C	Tree Scheduled for Protection	AC
F08-22	A,C	Tree Scheduled for Protection	AC
F08-23	A,C	Tree Scheduled for Protection	AC
F08-24	A,B,C	Tree Scheduled for Protection	AC
F08-25	C	Tree Scheduled for Protection	AC
F08-26	A,C	Tree Scheduled for Protection	AC
F08-27	A,C	Tree Scheduled for Protection	AC
F08-28	A,C	Tree Scheduled for Protection	AC
F08-29	A,C	Tree Scheduled for Protection	AC
F08-30	A,C	Tree Scheduled for Protection	AC
F08-31	C	Tree Scheduled for Protection	AC
F08-32	C	Tree Scheduled for Protection	AC
F08-33	A,C	Tree Scheduled for Protection	AC
F08-34	A,C	Tree Scheduled for Protection	AC
F08-35	C	Tree Scheduled for Protection	AC
F08-36	A,B,C	Tree Scheduled for Protection	AC
F08-37	C	Tree Scheduled for Protection	AC
F08-38	C	Tree Scheduled for Protection	AC
F08-39	A,C	Tree Scheduled for Protection	AC
F08-40	В,С	Tree Scheduled for Protection	AC
F08-41	C	Tree Scheduled for Protection	AC
F08-42	C	Tree Scheduled for Protection	AC
F08-43	A,C	Tree Scheduled for Protection	AC
F08-44	A,C	Tree Scheduled for Protection	AC
F08-45	A,C	Tree Scheduled for Protection	AC
F08-46	C	Tree Scheduled for Protection	AC
F08-47	C	Tree Scheduled for Protection	AC
F08-48	A,C	Tree Scheduled for Protection	AC



CITY OF AUCKLAND - DISTRICT PLAN

MAP REF	CAT.	DESCRIPTION	Authority
F08-49	A,C	Tree Scheduled for Protection	AC
F08-50	A,C	Tree Scheduled for Protection	AC
F08-51	A,C	Tree Scheduled for Protection	AC
F08-52	A,C	Tree Scheduled for Protection	AC
F08-53	A,B,C	Tree Scheduled for Protection	AC
F08-54	C	Tree Scheduled for Protection	AC
F08-55	A,C	Tree Scheduled for Protection	AC
F08-56	A,C	Tree Scheduled for Protection	AC
F08-57	A,C	Tree Scheduled for Protection	AC
F08-58	C	Tree Scheduled for Protection	AC
F08-59	A,B,C	Tree Scheduled for Protection	AC
F08-60	C	Tree Scheduled for Protection	AC
F08-62	C	Tree Scheduled for Protection	AC
F08-63	C	Tree Scheduled for Protection	AC
F08-64	C	Tree Scheduled for Protection	AC
F08-65	C	Tree Scheduled for Protection	AC
F08-66	C	Tree Scheduled for Protection	AC
F08-67	C	Tree Scheduled for Protection	AC
F08-70	C	Trees Scheduled for Protection	AC
F08-71	A,C	Tree Scheduled for Protection	AC
F08-72	C	Tree Scheduled for Protection	AC
F08-73	В,С	Tree Scheduled for Protection	AC
F08-74	C	Tree Scheduled for Protection	AC
F08-75	C	Tree Scheduled for Protection	AC
F08-76	C	Tree Scheduled for Protection	AC
F08-77	C	Trees Scheduled for Protection	AC
F08-78	C	Tree Scheduled for Protection	AC
F08-79	C	Tree Scheduled for Protection	AC
F08-80	C	Tree Scheduled for Protection	AC
F08-81	C	Tree Scheduled for Protection	AC
F08-82	A,B,C	Tree Scheduled for Protection	AC





MAP REF	CAT.	DESCRIPTION	Authority
F08-83	C	Tree Scheduled for Protection	AC
F08-84	C	Tree Scheduled for Protection	AC
Sheet F09			
F09-01	A4	Electrical Works (Substation), The Drive. (Refer to APPENDIX B)	VL
F09-02	C	Tree Scheduled for Protection	
F09-03	C	Tree Scheduled for Protection	
F09-04	C	Trees Scheduled for Protection	
F09-05	C	Tree Scheduled for Protection	
F09-06	C	Tree Scheduled for Protection	
F09-07	C	Tree Scheduled for Protection	
F09-08	C	Tree Scheduled for Protection	
F09-09	C	Tree Scheduled for Protection	
F09-10	C	Tree Scheduled for Protection	
F09-11	C	Tree Scheduled for Protection	
F09-12	C	Tree Scheduled for Protection	
F09-13	C	Tree Scheduled for Protection	
F09-14	C	Tree Scheduled for Protection	
F09-15	A1	Building Line for Road Widening, Greenlane West. (Refer to APPENDIX B)	ACC
F09-16	A4	Water Supply Purposes, One Tree Hill Domain. (Refer to APPENDIX B)	WSL
F09-17	A4	Water Supply Purposes, One Tree Hill Domain. (Refer to APPENDIX B)	WSL
F09-18	В	Concept Plan - Greenlane/National Womens Hospital. (Refer to APPENDIX B)	
F09-19	A1	Council Carpark, Greenlane West and Manukau Road, northern corner. (Refer to APPENDIX B)	ACC
F09-20	A1	Council Carpark, Greenlane West and Manukau Road, southern corner. (Refer to APPENDIX B)	ACC
F09-22	C	Building Scheduled for Protection	
F09-23	C	Tree Scheduled for Protection	
F09-24	В	Observatory and Planetarium Activity. Refer to Rule 9.7.1.3(5). (Refer to APPENDIX B)	
F09-25	C	Tree Scheduled for Protection	
F09-26	C	Tree Scheduled for Protection	



MAP REF	CAT.	DESCRIPTION	Authority
F09-27	C	Tree Scheduled for Protection	
F09-28	C	Tree Scheduled for Protection	
F09-29	C	Tree Scheduled for Protection	
F09-30	C	Trees Scheduled for Protection	
F09-31	C	Tree Scheduled for Protection	
F09-32	C	Tree Scheduled for Protection	
F09-33	C	Tree Scheduled for Protection	
F09-34	C	Tree Scheduled for Protection	
F09-35	C	Tree Scheduled for Protection	
F09-36	C	Trees Scheduled for Protection	
F09-37	C	Tree Scheduled for Protection	
F09-39	C	Tree Scheduled for Protection	
F09-40	C	Trees Scheduled for Protection	
F09-41	C	Tree Scheduled for Protection	
F09-42	C	Tree Scheduled for Protection	
F09-45	C	Tree Scheduled for Protection	
F09-46	C	Tree Scheduled for Protection	
F09-47	C	Tree Scheduled for Protection	
F09-48	C	Tree Scheduled for Protection	
F09-49	C	Building Scheduled for Protection	
F09-50	C	Building Scheduled for Protection	
F09-51	C	Tree Scheduled for Protection	
F09-52	C	Building Scheduled for Protection	
F09-53	C	Building and Site Surrounds Scheduled for Protection (Refer to APPENDIX B)	
F09-54	C	Tree Scheduled for Protection	AC
F09-55	C	Tree Scheduled for Protection	AC
F09-56	C	Tree Scheduled for Protection	AC
F09-57	C	Tree Scheduled for Protection	AC
F09-59	В,С	Tree Scheduled for Protection	AC
F09-60	C	Tree Scheduled for Protection	AC
F09-61	C	Tree Scheduled for Protection	AC





MAP REF	CAT.	DESCRIPTION	Authority
F09-62	C	Tree Scheduled for Protection	AC
F09-63	C	Tree Scheduled for Protection	AC
F09-64	C	Tree Scheduled for Protection	AC
F09-65	C	Tree Scheduled for Protection	AC
F09-66	C	Tree Scheduled for Protection	AC
Sheet F10			
F10-01	C	Building Scheduled for Protection	
F10-02	C	Building Scheduled for Protection	
F10-03	C	Tree Scheduled for Protection	
F10-04	C	Tree Scheduled for Protection	
F10-05	C	Archaeological/Geological Feature for Protection	
F10-06	C	Tree Scheduled for Protection	
F10-07	C	Building Scheduled for Protection	
F10-08	C	Tree Scheduled for Protection	
F10-10	C	Building Scheduled for Protection	
F10-11	C	Building Scheduled for Protection	
F10-12	C	Geological Feature for Protection	
F10-13	C	Tree Scheduled for Protection	
F10-14	A4	Water Supply Purposes, Cornwall Park. (Refer to APPENDIX B)	WSL
F10-15	A4	Water Supply Purposes, Cornwall Park. (Refer to APPENDIX B)	WSL
F10-16	A4	Water Supply Purposes, Cornwall Park. (Refer to APPENDIX B)	WSL
F10-17	C	Tree Scheduled for Protection	
F10-18	C	Tree Scheduled for Protection	
F10-19	C	Tree Scheduled for Protection	
F10-20	C	Tree Scheduled for Protection	
F10-21	C	Tree Scheduled for Protection	
F10-22	C	Trees Scheduled for Protection	
F10-23	C	Tree Scheduled for Protection	
F10-24	C	Tree Scheduled for Protection	
F10-25	C	Tree Scheduled for Protection	

MAP REF	CAT.	DESCRIPTION	Authority
F10-26	C	Tree Scheduled for Protection	
F10-27	C	Tree Scheduled for Protection	
F10-28	C	Tree Scheduled for Protection	
F10-29	C	Tree Scheduled for Protection	
F10-30	C	Trees Scheduled for Protection	
F10-31	C	Building Scheduled for Protection	
F10-32	C	Trees Scheduled for Protection	AC
Sheet F11			
F11-02	C	Building Scheduled for Protection	
F11-03	C	Building Scheduled for Protection	
F11-05	C	Trees Scheduled for Protection	
F11-06	C	Tree Scheduled for Protection	
F11-07	C	Building Scheduled for Protection	
F11-08	C	Building Scheduled for Protection	
F11-10	C	Tree Scheduled for Protection	
F11-11	C	Building Scheduled for Protection	
F11-12	C	Tree Scheduled for Protection	
F11-14	C	Tree Scheduled for Protection	
F11-15	A2	Police Patrol Base and Dog Section, Main Highway	MPOLICE
F11-16	A2	Ellerslie Primary School, Kalmia Street. (Refer to APPENDIX B)	MED
F11-17	A2	Penrose High School, Great South Road. (Refer to APPENDIX B)	MED
F11-19	C	Building Scheduled for Protection	
F11-20	В	Concept Plan - Great South Road, Ellerslie. (Refer to APPENDIX B)	
F11-22	A1	Building Line for Road Widening, Great South Road, east side 4m from road boundary. (Refer to APPENDIX B)	ACC
F11-23	A1	Building Line for Corner Cut Off, Robert Street and Main Highway intersection 6m by 6m corner cut off. (Refer to APPENDIX B)	ACC
F11-24	A1	Building Line for Corner Cut Off, Morrin Street and Robert Street intersection, 6m by 6m corner cut off. (Refer to APPENDIX B)	ACC
F11-25	A1	Building Line for Road Widening, Campbell/Great South Road(cnr). (Refer to APPENDIX B)	ACC
F11-26	A1	Council Carpark, Robert Street. (Refer to APPENDIX B)	ACC





MAP REF	CAT.	DESCRIPTION	Authority
F11-27	A1	Council Carpark, Main Highway (cnr Arthur Street). (Refer to APPENDIX B)	ACC
F11-29	A1	Community Centre, Findlay Street. (Refer to APPENDIX B)	ACC
F11-30	A2	Motorway Patrol Office, Tecoma Street	MPOLICE
F11-31	C	Tree Scheduled for Protection	
F11-32	C	Tree Scheduled for Protection	
F11-34	C	Trees Scheduled for Protection	
F11-35	C	Trees Scheduled for Protection	
F11-36	C	Tree Scheduled for Protection	
F11-37	C	Tree Scheduled for Protection	
F11-38	C	Tree Scheduled for Protection	
F11-39	C	Tree Scheduled for Protection	
F11-40	C	Trees Scheduled for Protection	
F11-41	C	Tree Scheduled for Protection	
F11-42	C	Tree Scheduled for Protection	
F11-43	C	Tree Scheduled for Protection	
F11-44	C	Tree Scheduled for Protection	
F11-45	C	Tree Scheduled for Protection	
F11-46	C	Tree Scheduled for Protection	
F11-47	C	Tree Scheduled for Protection	
F11-48	C	Tree Scheduled for Protection	
F11-50	C	Tree Scheduled for Protection	
F11-51	В	Character Overlay - Ellerslie (Refer to APPENDIX B)	
F11-52	A4	Telecommunication and Radiocommunication and Ancillary Purposes	Telecom NZL
Sheet F12			
F12-01	C	Building Scheduled for Protection	
F12-02	C	Tree Scheduled for Protection	
F12-05	C	Tree Scheduled for Protection	
F12-06	C	Tree Scheduled for Protection	
F12-07	C	Tree Scheduled for Protection	
F12-08	C	Tree Scheduled for Protection	

MAP REF	CAT.	DESCRIPTION	Authority
F12-09	C	Tree Scheduled for Protection	
F12-10	C	Tree Scheduled for Protection	
F12-11	C	Tree Scheduled for Protection	
F12-14	A4	Penrose Substation, Gavin Street. (Refer to APPENDIX B)	TRNSPWR
F12-16	C	Building Scheduled for Protection	
F12-17	C	Building Scheduled for Protection	
F12-18	C	Building Scheduled for Protection	
F12-19	C	Tree Scheduled for Protection	
F12-21	C	Tree Scheduled for Protection	
F12-23	C	Tree Scheduled for Protection	
F12-26	A1	Building Line for Road Widening and Corner Cut Off, 2.5m strip along Morrin Street frontage and Ladies Mile incorporating 6m by 6m corner cut off. (Refer to APPENDIX B)	ACC
F12-27	A1	Building Line for Road Widening, Main Highway, south side 4m from road boundary. (Refer to APPENDIX B)	ACC
F12-28	A4	Transmission Lines	TRNSPWR
F12-29	D	Vehicular Access Restriction, Ellerslie Panmure Highway. See Rule 12.8.2.4	
F12-30	A1	Proposed Accessway, Gavin Street to McNab Street Subway. (Refer to APPENDIX B)	ACC
F12-31	A1	Building Line for Corner Cut Off, Gavin Street and Wilkinson Road, north east corner 6m by 6m corner cut off. (Refer to APPENDIX B)	ACC
F12-32	A4	Electrical Works (Cable), Cawley Street	VL
F12-33	C	Tree Scheduled for Protection	
F12-34	C	Trees Scheduled for Protection	
F12-35	C	Tree Scheduled for Protection	
F12-36	C	Tree Scheduled for Protection	
F12-37	C	Tree Scheduled for Protection	
F12-38	C	Tree Scheduled for Protection	
F12-39	C	Trees Scheduled for Protection	
F12-40	C	Tree Scheduled for Protection	
F12-41	В	Concept Plan - Michael Park School. (Refer to APPENDIX B)	





MAP REF CAT. DESCRIPTION

Authority

F12-42

A4

Electricity Transmission Purposes: Penrose Portal (Gavin Street), Penrose to Hobson Street tunnel for the purposes of conveying electricity to the Auckland CBD. (Refer to APPENDIX B).

Note: The Penrose substation site is subject to an existing Trans Power designation (Penrose Substation). The Vector designation is the latest designation and the provisions of Section 177 of the Resource Management Act 1991 apply accordingly.

SECTION CONTINUED

Plan change annotations - key



Indicates where content is affected by proposed plan modification x. Refer to plan modification folder or website for details.



Indicates where the content is part of plan modification x, which is subject to appeal.

<u>Underlined</u> content to be inserted.

Struck through content to be deleted.