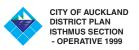
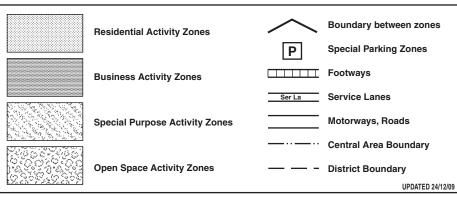


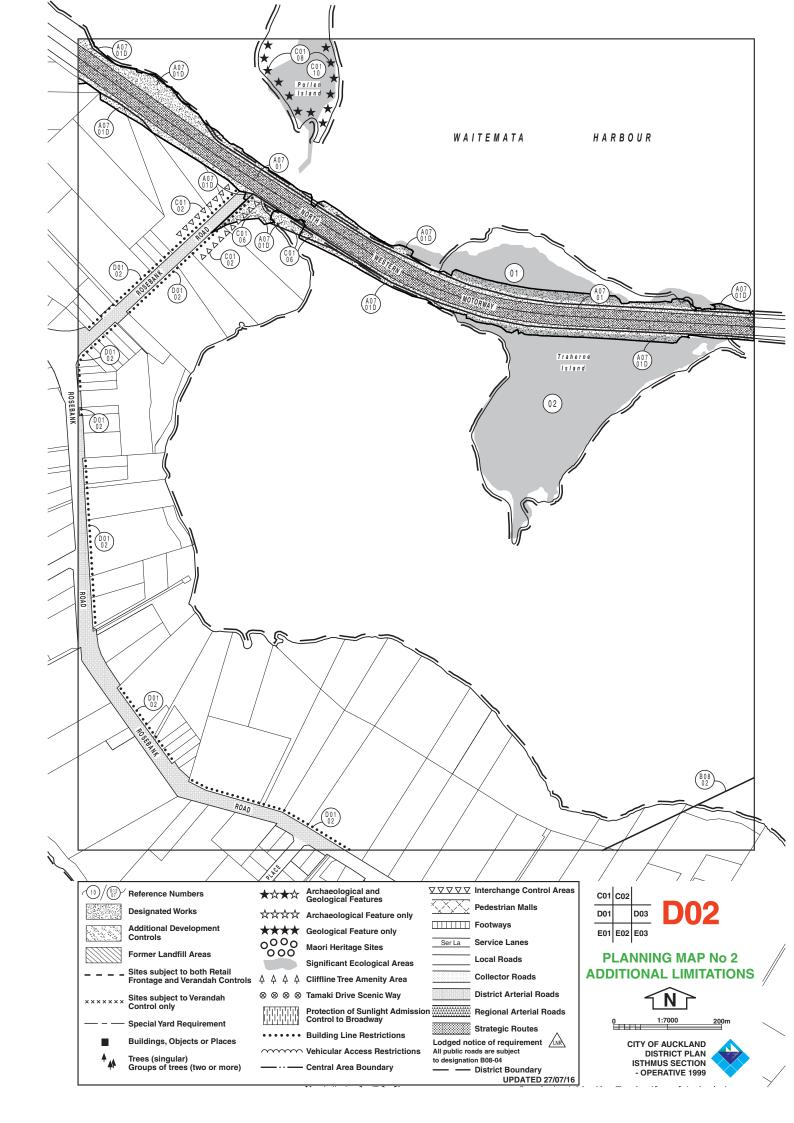
PLANNING MAP No 1
ZONING

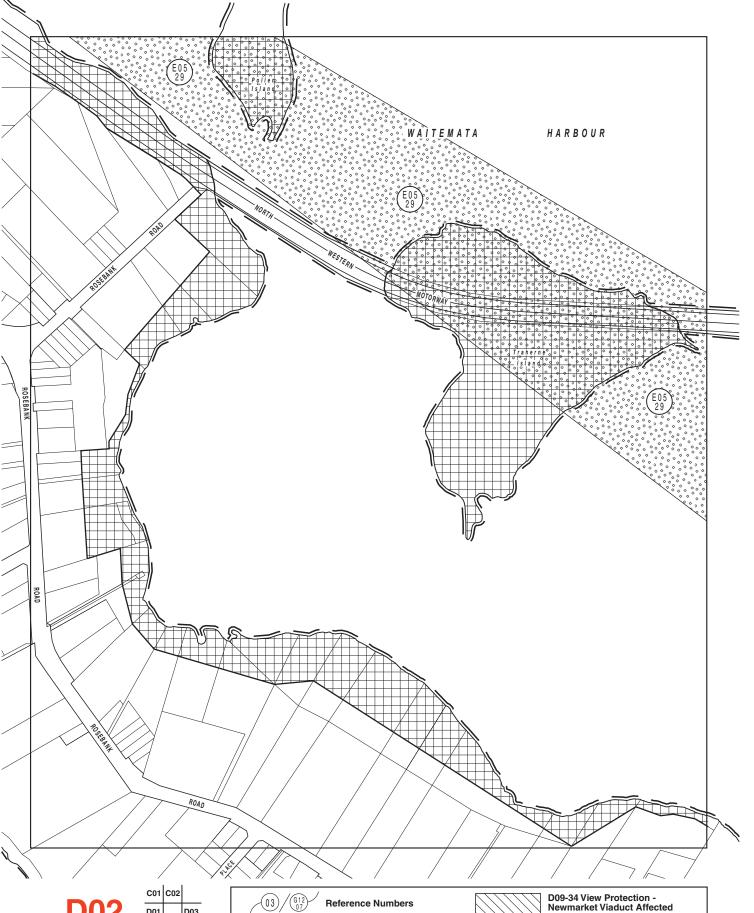


0 1:7000 200









**D02** 

C01	C02	
D01		D03
F01	F02	F03

**PLANNING MAP No 3 ADDITIONAL LIMITATIONS** 



0 1:7000



