
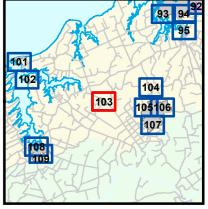


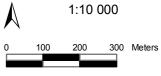
## Map Series 1A: Auckland Regional Plan:

Air, Land & Water Map 103

Patumahoe Franklin







This Document is Not to be Reproduced or Replicated in Any Way

Digital Cadastral Database, LINZ Crown Copyright Reserved

ARC GIS Unit - 21 October 2010

This map is subject to Proposed Variation 3: Extension to the Urban Air Quality Management Areas, Takanini Structure Plan Areas 6A and 6B. Refer to www.arc.govt.nz

