# 4 References

- Auckland Regional Council. 2002: Proposed Auckland Regional Plan: Air, Land and Water. ARC Proposed Regional Plan, 21 Pitt Street, Auckland, 402 pages.
- ANZECC 2000: Australian and New Zealand Guidelines for Fresh and Marine Water Quality. National Water Quality Management Strategy. Australia and New Zealand Environment and Conservation Council. Agriculture and Resource Management Council of Australia and New Zealand. Canberra, Australia.
- Crowcroft, G. & Bowden, D. 2002: Auckland Water Resource Quantity Statement 2002, Surface water and groundwater resource information, availability and location, ARC Technical Publication (TP171), 21 Pitt Street, Auckland, 120 pages.
- Daughney, C.J. 2007a: Groundwater Quality State and Trends in the Auckland Region 1998- 2004, ARC Technical Report 353 (TP353), 21 Pitt Street, Auckland, 96 pages.
- Daughney, C.J. 2007b: Spreadsheet for Automatic Processing of Water Quality Data, 2007 Update, GNS Science Report 2007/17, 18 pages.
- Edbrooke, S.W. 2001: Geology of the Auckland Area, Institute of Geological and Nuclear Sciences, Lower Hutt, Scale 1:250,000 Geological Map 3, 74 pages.
- Fetter, C.W. 1992: Contaminant Hydrogeology, Dept. of Geology, University of Wisconsin-Oshkosh, Macmillan Publishing Company, 458 pages.
- Helsel, D.R. & Cohn, T.A. 1988: Estimation of Descriptive Statistics for Multiple Censored Water Quality Data, Water Resources Research, Vol. 24, No.12, pages 1997-2004.
- Helsel, D.R. & Hirsch, R.M. 1992: Statistical Methods in Water Resources, Studies in Environmental Science, v. 49, Elsevier, Amsterdam, 529 pages.
- Kermode, L.O. 1992: Geology of the Auckland Urban Area, Scale, Institute of Geological and Nuclear Sciences, Lower Hutt, 1:50,000 Geological Map 3, 63 pages.
- Ministry of Health, 2005: Drinking-water Standards for New Zealand 2005. Ministry of Health, Wellington, 171 pages.

- Rosen, M.R. & White, P.A. 2001: Groundwaters of New Zealand, New Zealand Hydrological Society, Wellington North, 498 pages.
- Scoble, R. 1997: Methodology for a Long Term Baseline Ground Water Chemistry Programme, ARC Working Report 71 (WR71), 21 Pitt Street, Auckland, 40 pages.
- Scoble, R. 2000: Optimisation of the Long Term Groundwater Chemistry Programme, ARC Working Report 77 (WR77), 21 Pitt Street, Auckland, 95 pages.
- Vujnovich, S.T. 2001: Auckland Region Long Term Baseline Groundwater Chemistry Programme 3yr Data Summary Report. ARC Working Report 95 (WR95), 21 Pitt Street, Auckland, 98 pages.

# Appendix 1: Monitoring Bore Site Information

Site 1: Quintals Road, Omaha

**Site I.D. No:** 6437005

Waitemata Sandstone Aquifer

**NZMS 260 Ref:** R09: 665 400

**Lat / Long:** 36° 19' 46.6" S, 174° 44' 9.8" E

Casing depth: 94.00 metres

**Bore Depth:** 129.60 metres **Elevation:** 12.82 metres

Casing diameter 0.200 m

The Quintals Road site has four bores. Two are visible in the photograph, and the remaining two are on the road verge. The 200mm-diameter bore is the bore to

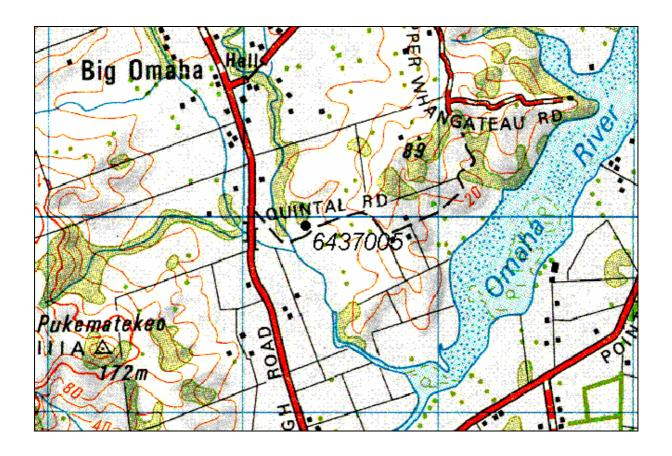
be sampled.

Care needs to be taken with the 200mm-diameter bore, which has the hinged green cover, as it is very easy to drop equipment down the open bore.

Discharge pumped water to the roadside ditch.

Average Pumping Time: 3hrs 50 minutes





#### Site 2: Waiwera Thermal Resort Bore I.D. No:

Waitemata Sandstone Geothermal NZMS 260 Ref: R10: 634 158

Lat / Long: Casing depth:

Bore Depth: Casing diameter:

**Elevation:** TOC = 0.420 m above ground level

Private production bore – utilised as supply for adjacent public swimming pools complex. Access to borehead provided by company, *so long as 24 hours advance notification is provided*.

Contact site manager for access.

Sampling carried out by opening tap on side of casing, at borehead, while pump is running – flush for 2 minutes prior to sampling.

**NOTE**: **DO** *NOT* place electronic meters in flow or sample – discharge from bore is too hot!

#### Site 3: Parakai – Aquatic Park

Bore I.D. No:

Waitemata Sandstone Geothermal

Q10: 386 037

Lat / Long:

**Elevation:** 

Casing depth:

NZMS 260 Ref:

Depth:

Casing diameter 0.200 m

TAP = 1.36 m above ground level

Sample collected from side of production bore, servicing the Aquatic Park pool complex. Access gained by phoning site manager at least 48 hours prior to site visit.

Bore confined by wooden shed located in public reserve, 50 m west of main pool complex.

Sample collected from dedicated valve at borehead – flush for two minutes prior to collecting sample, *whilst pump is running*.

Aquatic Park staff *MUST* accompany ARC staff on this site, to prevent inadvertent damage to pump mechanism.

**NOTE**: **DO** *NOT* place electronic meters in flow or sample – discharge from bore is too hot!

## Site 4: Rimmer Rd, Kaipara

Kaipara Sand Aquifer

**Lat / Long:** 36° 41′ 13.2" S, 174° 24′ 1.3" E **Bore Depth:** 63.50 metres **Elevation:** 33.74 metres

The site can become difficult to access during the winter months due to soft ground around the borehead. Access by 4WD vehicle if possible, or park safely on the road.

**Average Pumping Time: 1 hour** 

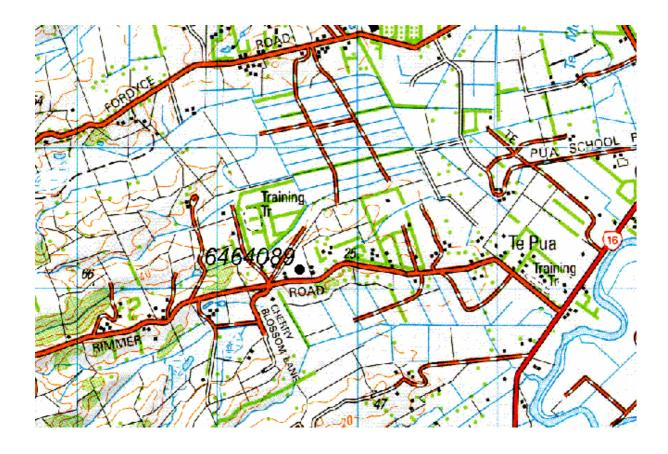
**Bore I.D. No:** 6464089

**NZMS 260 Ref:** Q09: 366 011

Casing depth: 49.50 metres
Casing diameter: 0.100 m

TOC = 0.360m above ground level





#### Site 5: Chenery Rd, Orewa

Waitemata Sandstone Aquifer

**Lat / Long:** 36° 36′ 47.4″ S, 174° 42′ 6.4″ E **Bore Depth:** 500.00 metres **Elevation:** 37.33 metres

This site was a municipal supply bore for the Hibiscus Coast. Currently disconnected from reticulation but with the pump remaining.

Bore requires approximately 1.5m<sup>3</sup> purge (meter still installed) to sample bore water rather than static water in riser.

Contact **Rodney Water** to organise access to the pump shed.

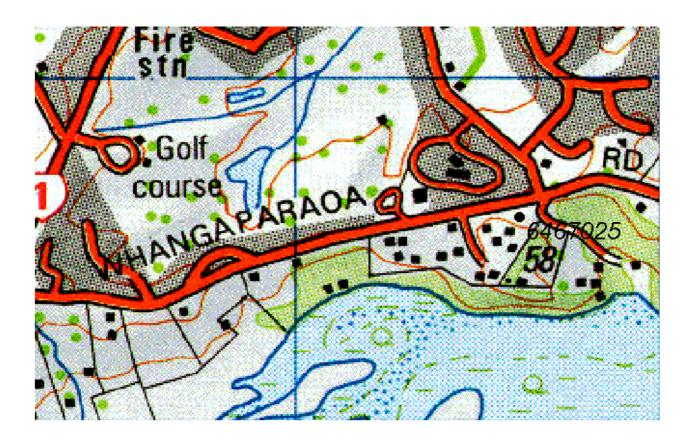
**Bore I.D. No:** 6467025

**NZMS 260 Ref:** R10: 626 086

Casing depth: 151.00 metres
Casing diameter: 0.150 m

TOC = 1.06 m above ground level





#### Site 6: Waitakere Rd Shallow

Waitemata Sandstone Aquifer

**Lat / Long:** 36° 47′ 5.3″ S, 174° 33′ 33.3″ E

**Bore Depth:** 15.04 metres **Elevation:** 22.63 metres

Cased to 10.0m, screened to 15.040m.

The site is very shallow and regularly shows high suspended sediment levels during initial pumping.

Care must be taken with parking as far off the road as practicable at this site as the bore is located immediately after a blind corner.

**Average Pumping Time:** 1 hour 25 minutes

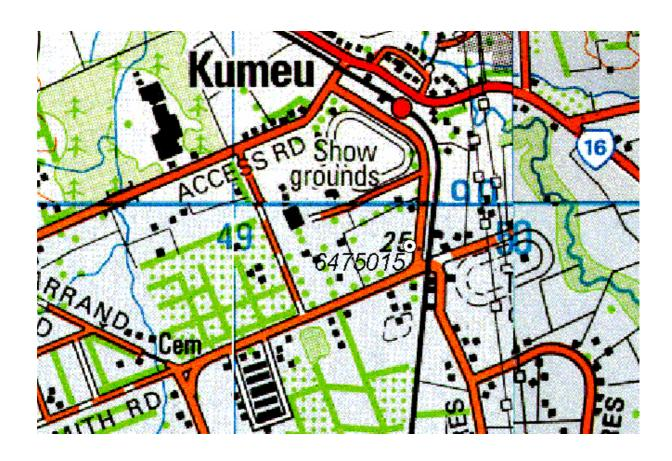
**Site I.D. No:** 6475015

**NZMS 260 Ref:** Q11: 497 898

Casing depth: 10.00 metres
Casing diameter: 0.050 m

TOC = 0.510 m above ground level





## Site 7: Waitakere Rd Deep

Waitemata Sandstone Aquifer

Lat / Long: to be confirmed

**Bore Depth:** 150.00 metres **Elevation:** 33.182 metres

This site has a dedicated pump installed for sampling for the NGMP.

Dedicated pump installed 3 July 1998. *Grundfos* Mod. MP-1.

**Average Pumping Time:** 1 hour 25 minutes

**Site I.D. No:** 6474003

**NZMS 260 Ref:** Q11: 495 898

Casing depth: 78.00 metres
Casing diameter: 0.100 m

TOC = 0.315 m above ground level



